Activities of LMB during period of COVID

Baltic Surveyors Forum, Viljandi, 03.06.2022.

Jānis Kokins Jānis Klīve



Content

- Changes in legislation
- Social activities
- Profesional activities
- Statistics of industry





State Land Service opens data



From 2022 State Land Service opens various of data:

- Cadastral Information System
- State Address Register Information System
- Central database of high-detail topographic information
- Encumbered areas information systems





Amendment to the cadastral survey regulations

Work is underway on changes in the regulatory framework governing cadastral surveying in Latvia. Main goals are:

- Facilitate the ZKU process
- Bring the legislation closer to real life
- Reduce the number of documents to be prepared
- Include the views and suggestions of the major real estate managers (LVM, LCM) in the legislation





Procedures for Ensuring the Protection of Information on Real Estate Objects Important for National Security and National Defense

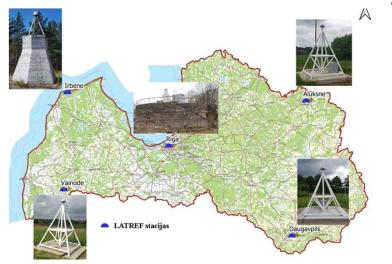
Will regulate the procedure for restriction of geospatial information of objects of national importance

Data sets:

- Encumbered areas information systems
- Central database of high-detail topographic information
- Cadastral Information System



New coordinate system LKS-20 - coming soon



So far:

- Modernization of Latvia's geodetic coordinates should be performed according to the principle of two networks with dynamic LATREF and LatPos coordinates. At the same time, maintain static coordinates for the entire national geodetic network
- To choose April 12, 2020 as the new date for the realization of Latvia's geodetic coordinates



New profession standart





- Existing standards are outdated
 - Cartogrpahy engineer
 - · Geodesy engineer
 - Land survey engineer
- Work is underway on a new professional standard that would bring together all areasCartogrpahy engineer
 - Geospatial information engineer

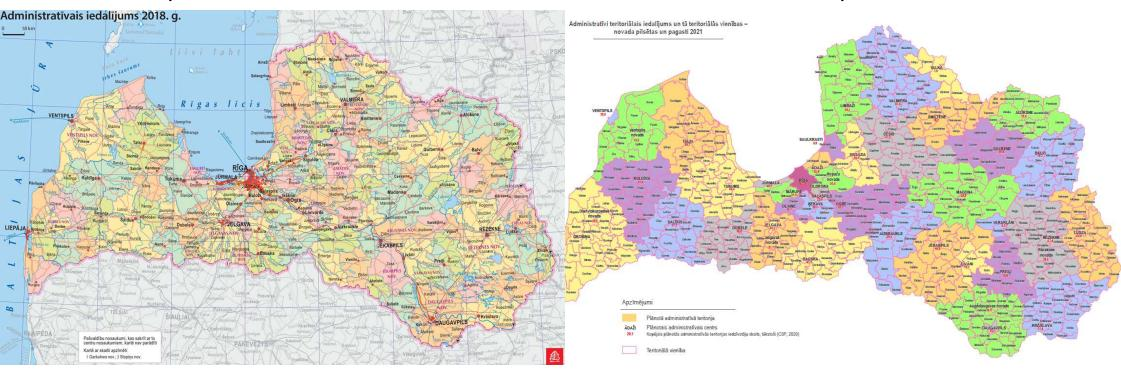


Reform of Administrative teritories

From 119 to 43 municipalitie's since 01.07.2021.

119 municipalitie's:

43 municipalitie's:





Reform of Administrative teritories

From 119 to 43 municipalitie's since 01.07.2021.

Changes for surveyors:

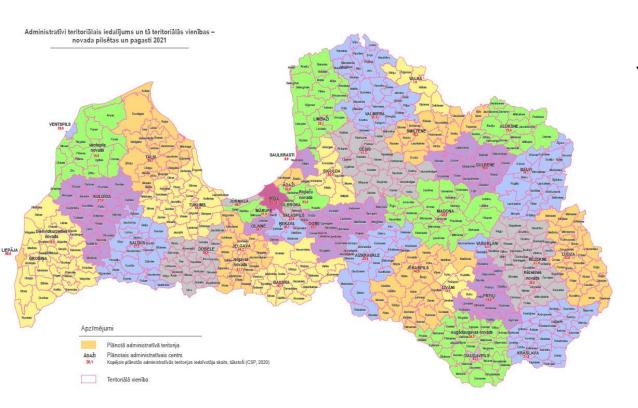
✓ New contact points for...

✓ Municipalities and utility companies

✓ Local rules and acts

✓ Change of system/ people

✓ Little mess for some time







18. MĒRNIEKU SPORTA SPĒLES -LAIVU BRAUCIENS PA DAUGAVAS LOKIEM

Sporting events

-2019: Surveyors` sports games – boat trip by Daugava river (organised by LMB)

-**2021:** Surveyors` sports games – boat trip combined with professional development cources (*organised by LKĢA*)

-2022: First surveyors` open air festival (coming soon on september and will be organised by LMB)



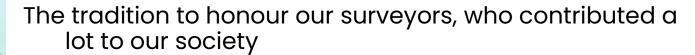


100th anniversary since Latvian Association of Surveyors was founded





Awards ceremony



ATZINĪBAS ZĪME (Appreciation badge)

GODA ZĪME (Honorary badge)

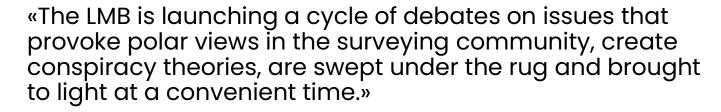








Discussion cycle «Akmens zābakā»



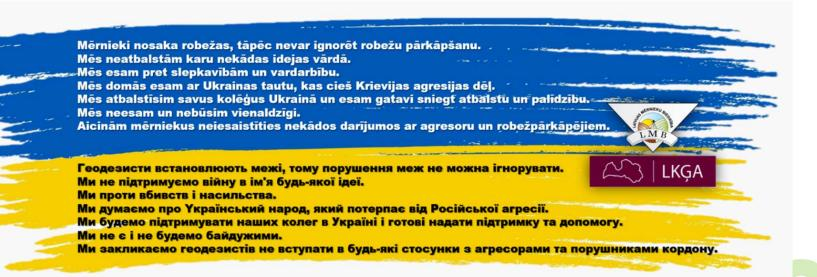
- Started in covid period and are held online with live stream on Facebook
- So far two episodes





Donation to the people of Ukraine

The general meeting of LMB members approved the decision to make a donation to help the victims of the war in Ukraine and to reserve money for further assistance







LMB mēnešraksts











LMB mēnešrak 2021 JANVĀRIS - APR

LMB portal

Atenas (Griekoja).

20.-25.06.2021. gada FIG Darba nedėja notiks Niderlandi

Monthly News-leaf

Electronic (PDF with links)

LMB mēnešraksts

Every month LMB prepares a monthly News-leaf:

Available to all members and certified surveyors on

LMB mēnešraksts



LMB mēnešraksts















ALDIS PIZĀNS

KANDIDĀTS UZ VALDES PRIEKŠSĒDĒTĀJU

"Sertificēta persona ģeodēzisko darbu veikšanā. Pieredze nozarē: esmu darbus sācis kā ģeodēzista palīgs SIA "3D Projekts", turpinot to SIA "RKF Transceltnieks", pēc RTU absolvēšanas ieguvu sertifikātu ģeodēzijas darbos. Turpināju strādāt SIA "RF Transceltnieks", kā

Šobrīd esmu SIA "DOMA-BŪVE" Geodēzijas nodaļas vadītājs, uzņēmuma ģeodēzijas nodaļa ir ieguvusi SIA "MDC" balvu par kvalitatīvi izstrādātiem darbiem. Veiksmīgi piedalās būvniecības procesos gan sava uzņēmuma projektos, gan sadarbības partneru.

LMB esmu bijis revīzijas komisijas loceklis 3 gadus.

Pēc tam 6 gadus darboijes LMB valdē. Esmu piedalījies Inženieru Komunikāciju turētāju padomes sēdēs un esmu paudis nozares nostāju un izteicis ieteikumus. Esmu darbojies arī profesijas standarta darba grupā. Esmu veicinājis un piedalījies pārrunās ar apdrošināšanas kompānijām, pie kopīga piedāvājuma LMB biedriem, kas ir sekmīgi izdarīts.

Pēdējos gados aktīvi darbojos pie LMB mājas lapas un portāla modernizācijas.

LMB valdes priekšsēdētāja atskaites punkti un mērķi, kurus īstenošu:

1. Turpināt LMB sāktos darbus un projektus.

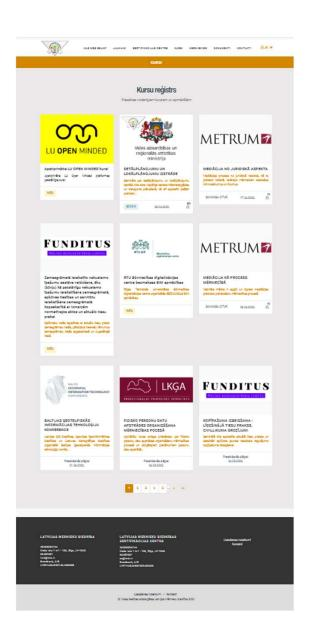
UZŅĒMUMS: SIA "DOMA-BŪVE"

NOZARĚ: 12 gadi

- 2. Risināt ADTI jautājumus un turpināt procesu un pakalpojumu uzlabošanu/modernizāciju
- 3. Veicināt, lai LMB SC centrs kļūtu par vienīgo sertifikācijas centru.
- 4. Attīstīt plašāku jauno speciālistu piesaisti. Ģeodēzijas un mērniecības nozares popularizēšana
- 5. Turpināt aktīvi uzrunāt RTU un LLU jauno speciālistu iesaisti LMB.
- Līdzdarboties un piedalīties uznēmēidarbības formu sakārtošanā, veicinot nozares pievilcību speciālistu vidū.
- Veicināt sadarbību ar valsts iestādēm, aktīvi piedalīties diskusijās un deleģēt valdes locekļus darba grupās.
- 8. Sadarboties ar Latvijas Ģeotelpiskās informācijas aģentūru un Valsts zemes dienestu savstarpējā zināšanu apmaiņā, t.sk. mērnieku izglītošanā.
- 9. Diskutēt un risināt aktuālus un kadastra problēmiautājumiem ar Valsts zemes dienestu
- 10. Piedalīties vidēja un ilgtermiņa nozarei būtisku jautājumu noteikšanā.

New board and chairman of LMB

- LMB board consists of 8 members and 1 chairman
- Each year 2 members are changed
- Last two general meetings (with election) was held online
- Because of covid this year 4 members of board have been changed
- We have elected new chairman Aldis Pizāns

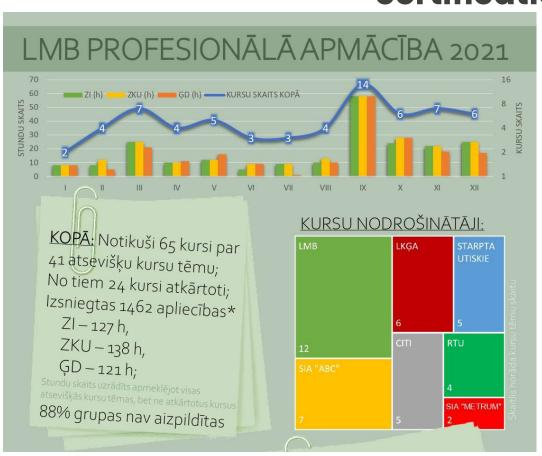




Professional development courses and certification

- From 06.2019. professional development courses in amount of at least 40 hours in a five-year period are required
- LMB is the official holder of the course register
- The organization of the courses has supplemented the budget of the LMB
- The goal is a single certification center

Professional development courses and certification













Cooperation memorandum

LMB <u>has signed</u> an agreement on cooperation with such organizations:

- Latvian Geospatial Information Agency
- State Land Service
- State Revenue Service

LMB <u>are planing to sign</u> an agreement on cooperation with:

Latvian Association of Cartographers and Geodesists





Statistics of Topography surveys

The total number of registered surveys compare to previous year:

Note: data provided by Ltd «Mērniecības Datu Centrs» – covers only part of Latvia!

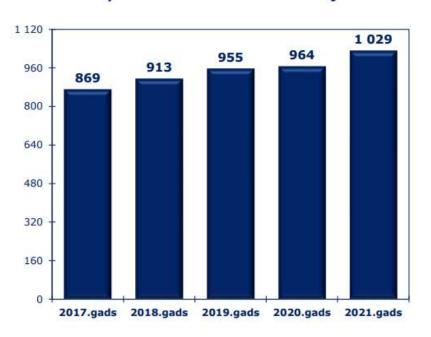
	2018-2019	2019-2020	2020-2021
Topography	12.0%	6.9%	17.3%
As-built surveys	11.2%	14.7%	4.5%
Avarage	11.6%	10.8%	10.9%

Statistics from Taxation authority

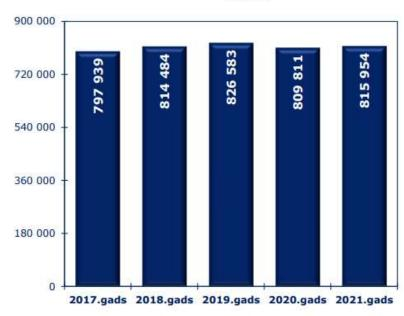
Average number of employees: in surveying and in Latvia totally



Vidējais darba ņēmēju skaits mēnesī pie mērniecības darbu viecējiem



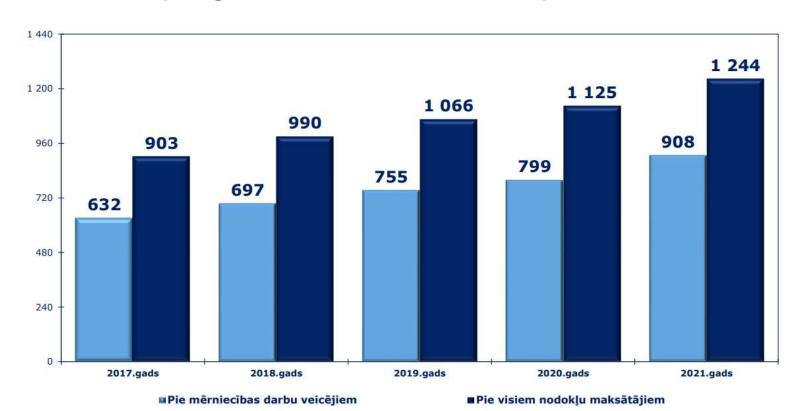
Vidējais darba ņēmēju skaits mēnesī valstī





Statistics from Taxation authority

Average bruto salary for employees (EUR): in surveying and in Latvia totally









Average number of employees – Average working h – Average EUR/h

Surveyor

Land use ing.

Surveyor assistant

Worker

Board member

Profesijas nosaukums	Vidējais darba vietu skaits	Vidējais nostrādāto stundu skaits	Vidējā stundas tarifa likme, EUR
Mērnieks	208	109 (+8,0%)	8,15 (+9,9%)
Zemes ierīcības inženieris	165 (+3,9%)	76 (+7,6%)	7,50 (+4,3%)
Mērnieka palīgs	79 (+35,5%)	117 (-0,6%)	6,46 (+6,1%)
Palīgstrādnieks	57 (+25,6%)	117 (+0,6%)	6,74 (+11,3%)
Valdes loceklis	47 (+36,5%)	110 (+8,7%)	7,52 (+7,9%)



Jānis Klīve, janis.klive@mdc.lv Jānis Kokins, janis@limbazumernieks.lv

